

Ageing well: be active! A Grundtvig project – 2012-2014

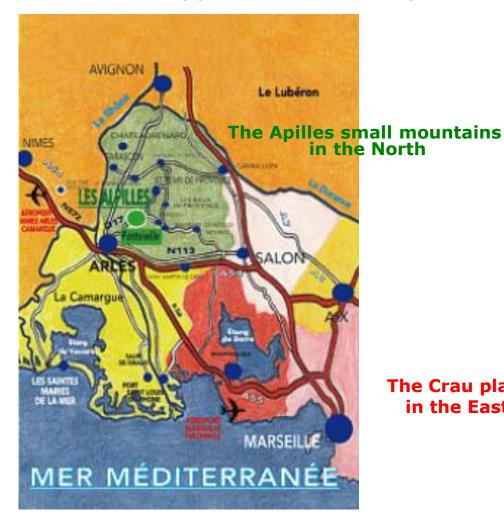
CCI PA's (France) contribution: Nature & Environment







Arles is like a door opening on three different types of landscapes:



The Crau plain in the East

The Rhone river delta with the Camargue in the South

Source of the map: http://www.fontvieille-provence.com/office-de-tourisme-fontvieille/situation.php









All these places have natural particularity which merit special protection...

The Crau's agricultural products benefit from different labels.

The Alpilles is Regional Nature Park since the year 2007.

The Regional Nature Park of Camargue is much older since it was created in 1975. Furthermore, it has in its heart a natural reserve (higher protection) and it is a UNESCO biosphere reserve.

Now, let's go on a short visit...

The Crau

The plain of Crau is well known for its sheeps flocks.



Every year, there is the transhumance:
in spring time,
the sheeps are taken to the mountains (Alpes).
They go through villages.





Then in automn they come back to the plain of Crau for the winter.






This area is also a land of market gardenning and orchard (especially peaches and apricots).



The Alpilles



They are small mountains with a warm and dry climate.








The main agricultural activity in the Alpilles is the olive growing.


The Camargue is a land of water, sand, salt and wind....



Long wild sands beaches spread along the Mediterranenan sea.




Pink flamingoes in the salt marshes





Black bulls and white horses

















A paradise for birds



But...
We also have to stop doing this:





So we all should follow paying attention and educating children about preservation of the nature.



Thank you for your attention. Think and ACT green!





